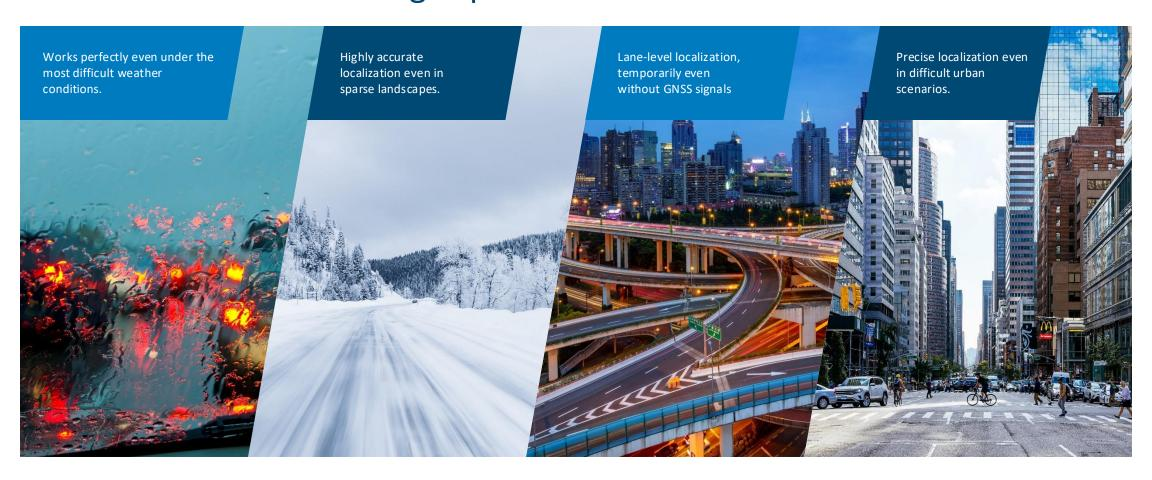


Software and Services

\boxtimes

Connected map services Solution for natural driving experience

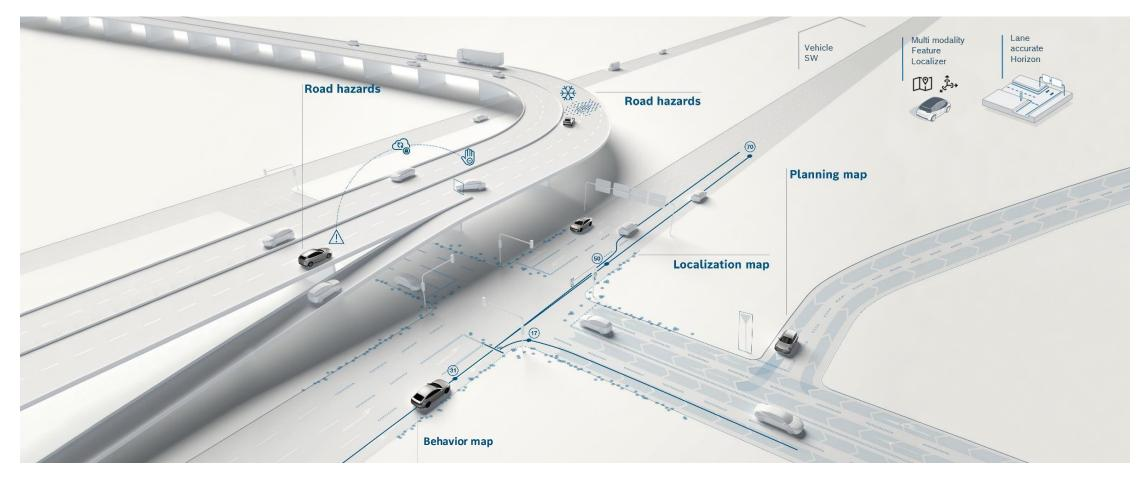




Connected map services

Software Sand Services

Enhanced mobility experience via crowd-based maps



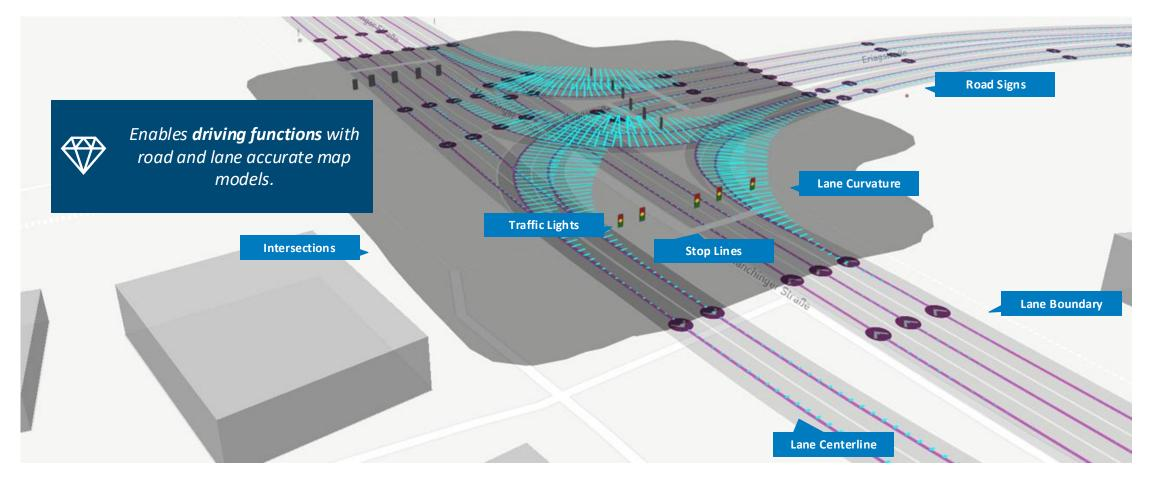






Connected map services Planning layer





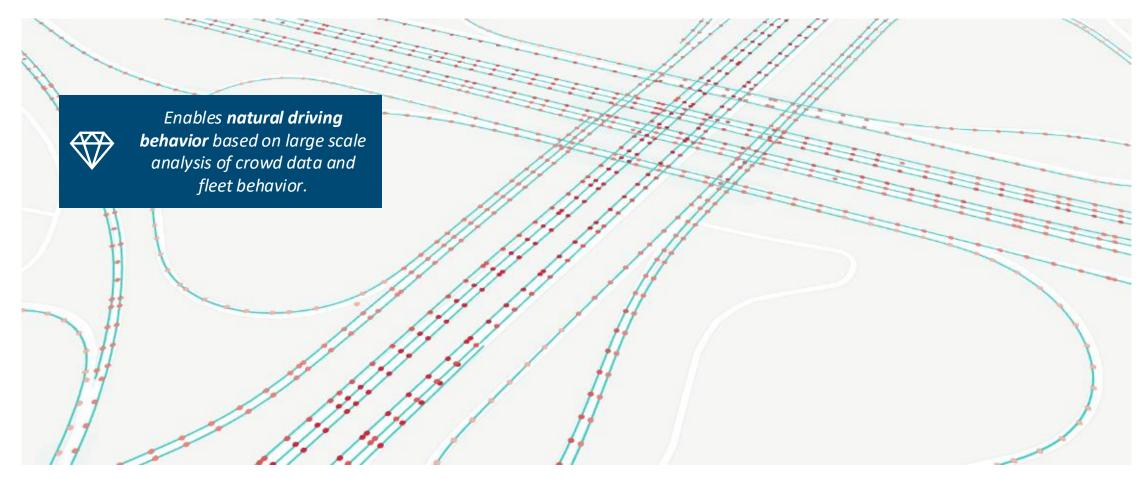






Connected map services Behavior layer









Software and Services

Connected map services Localization layer

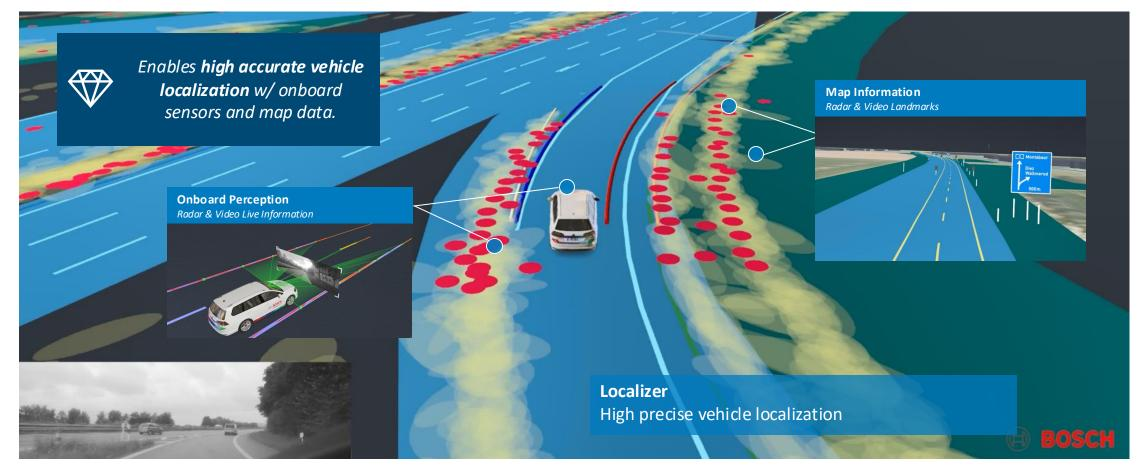






Connected map services Localizer











Software and Services



Connected map services Road hazards

We promise that our service is beneficial

For you as driver

To receive real-time warnings about various hazards in advance

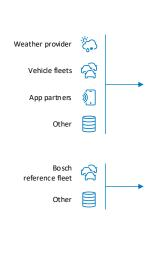
To enjoy a stress-free and safer journey To ensure a positive user experience with only essential and pertinent warnings

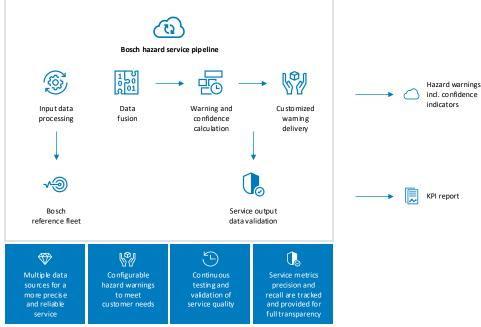
For you as an OEM

To have a lean solution with minimal Integration effort

To achieve a better NCAP rating To gain a competitive advantage by Increasing road safety

How does it work?











Connected map services Why choose Bosch connected map services



>30

years of system and sensor expertise



Robust and lane-accurate localization to the centimeter in all weather conditions



Event and priority triggered map updates from daily up to weekly





Open cross-OEM ecosystem without lock-ins



Combined radar and video mapping – a Bosch USP

>2 billion

kilometers harvested since January 2021



Map service coverage beyond highways on the five highest road classes







